







AL WARQA PROVIDES THE FOLLOWING CAD AND GIS ASSISTANCE TO CON-SULTANTS/ CONTRACTORS IN LINE WITH ABU DHABI MUNICIPALITY REQUIREMENT FOR SPATIAL DATA SUBMISSION

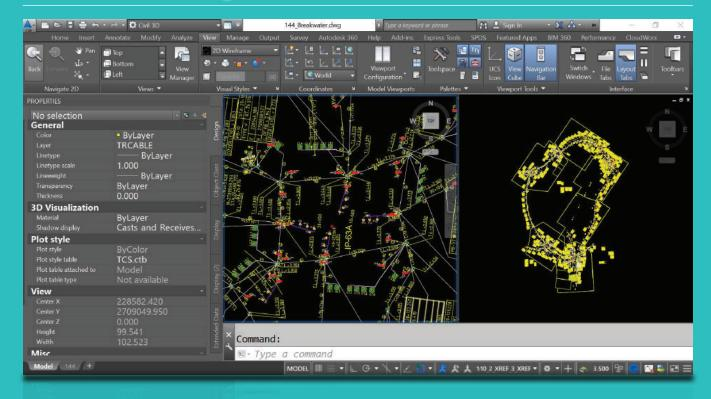
AL WARQA SURVEY WORKS

P.O.BOX 132803, ABU DHAB

Tel: +971-2-5531234 | Email: alwarqa1@emirates.net.ae Fax: +971-2-5535207 | Web:www.alwarqasurvey.com







- CAD STANDARDIZATION OF SPATIAL DATA
- GIS CONVERSION AND STANDARDIZATION OF SPATIAL DATA



PROFESSIONAL
SERVICE
IN TIME DELIVERY
FLEXIBLE PRICING
PRECISE PLANNING

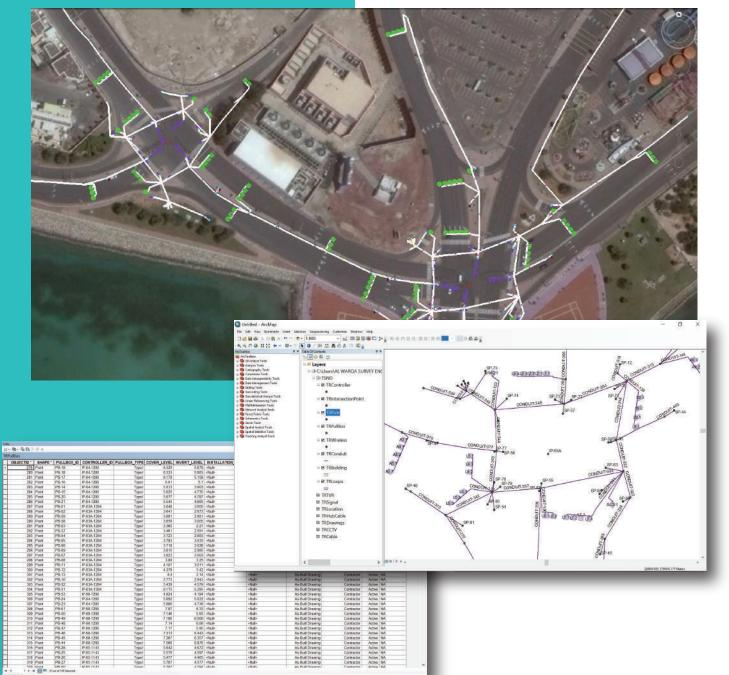
ONE OF THE LEADING SURVEYING COMPANIES IN UAE, OFFERS ASSISTANCE NOT ONLY IN SURVEY WORKS BUT WITH CAD/GIS OPERATIONS AS WELL.

Al Warqa Survey Engineering design, build, install, and commission complete Geospatial infrastructures as turn key solutions of Abu Dhabi Municipality requirements.

Al Warqa GIS team of professionals has developed customized applications & solutions for a host of different clients. Al Warqa versatile GIS experience has enabled it to offer affordable and comprehensive services to small businesses and large enterprises alike.

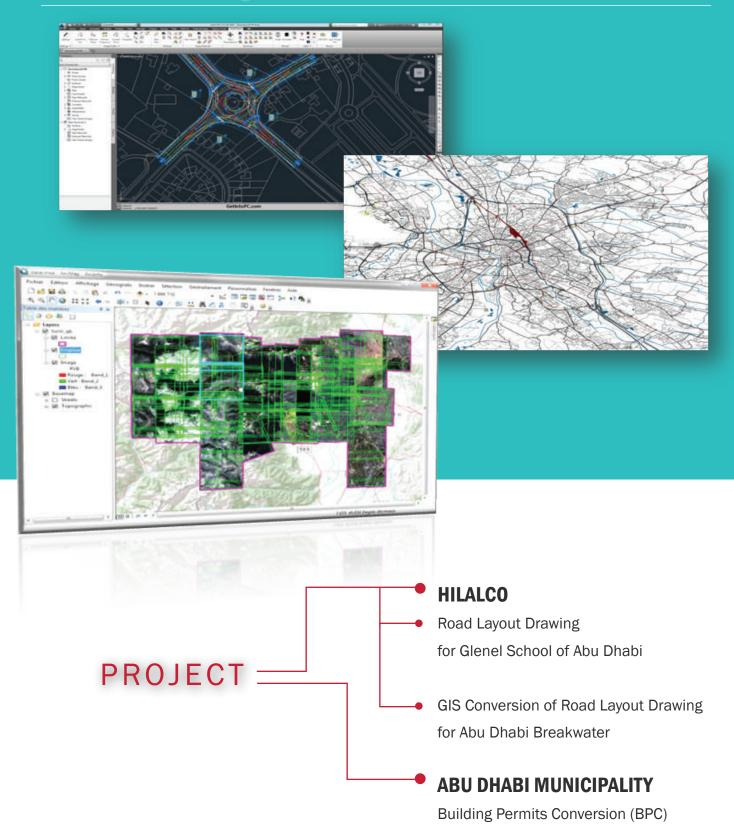






WE AIM TO STRENGTHEN
OUR RELATIONSHIP WITH
CLIENTS WITH OUR SURVEY
CAPABILITIES AND OFFICE
WORKS ASSISTANCE
THROUGH OUR CAD AND
GIS KNOWLEDGE.







AL WARQA SURVEY WORKS

P.O.BOX 132803, ABU DHABI

Tel: +971-2-5531234 | Email: alwarqa1@emirates.net.ae Fax: +971-2-5535207 | Web:www.alwarqasurvey.com